

## **Alamein Street Intersections Upgrade**

**Beenleigh** 



We are upgrading two local intersections for better road safety.

This project will improve access to the nearby town square, transit centre and shopping areas.



Safer intersections



Improved traffic flow and pedestrian access



More reliable travel times



Planning for our future

### What's happening?

We're upgrading intersections on Alamein Street at George and Main streets in Beenleigh.

The upgrades will provide improved traffic flow, more reliable travel times and safer movement for motorists, bike riders and pedestrians.

As the major ring road around the Beenleigh Town Centre, Alamein Street experiences significant pedestrian activity due to its proximity to the transit centre and adjacent businesses.

#### **George Street intersection upgrade includes:**

- > new traffic signals
- > CCTV camera monitoring
- > modified traffic islands
- > new kerb, channel and ramps
- > landscaping.

#### **Main Street intersection upgrade includes:**

- > new traffic signals
- > changes to the existing footpath, including new kerb ramp
- > reconstructed traffic nose cone
- > new block wall
- > pavement resurfacing.

# **Alamein Street and Main Street Intersection Upgrade**

Beenleigh



## Legend

Road reserve boundary

New concrete footpath and kerb ramps

Map indicative only.



New traffic signals through and right turn New traffic signal mast arm

New traffic signal pit

New traffic signal post

New road pavement rehabiliation



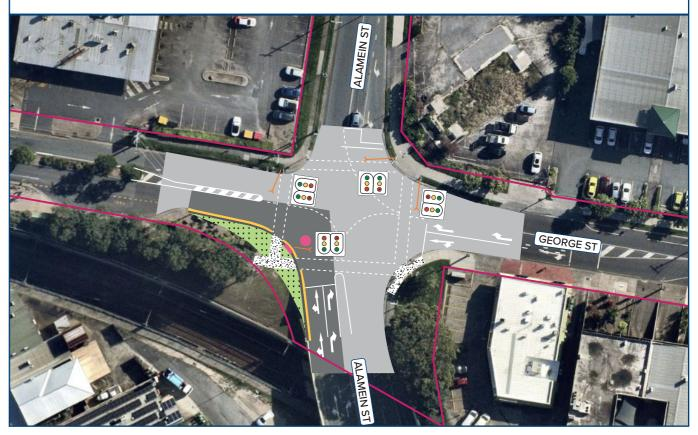
New pavement markings



New 'No parking' line

## **Alamein Street and George Street Intersection Upgrade**

Beenleigh



### Legend

Road reserve boundary



New turfing

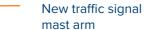


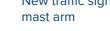
New concrete footpath and kerb ramps



Map indicative only.

New traffic signals through and right turn control







New pavement markings



New 'No parking'





### When is it happening?

Construction is scheduled to start in early November 2024 and expected to conclude in mid-2025 (construction and weather conditions permitting).

To minimise traffic disruptions, most works will take place at night between 8:00pm to 5:00am, Friday to Wednesday and 9:00pm to 5:00am on Thursdays.

If activities are required during daytime hours, nearby residents and businesses will be notified.

### What can I expect?

Every effort will be made to minimise disruption, however some temporary impacts can be expected. Road users are encouraged to plan their journey and allow extra travel time.

#### **Temporary impacts**

- Changed traffic conditions including reduced speed limits, road or path closures and detours
- > Increased noise, dust, and vibration
- > Temporary loss of street parking

#### What are we doing?

- > Detours will be in place
- > Changes will be signed
- Impacted properties or businesses will be notified

## Our road network commitment

These projects are part of Council's investment in roads and transport solutions to keep our city moving.

Ongoing economic growth in Logan means we need to deliver a sustainable and reliable transport network.

With our population set to almost double by 2041, improving our road network is one of the ways we are unlocking Logan's potential and preparing for the future.



Early November 2024

Expected project start

Mid-2025

Construction scheduled to conclude

## **Project funding**

The Alamein Street Intersections
Upgrade project is proudly funded by the
Queensland Government through the Transport
Infrastructure Development Scheme (TIDS), and
Logan City Council.

#### More information

 logan.qld.gov.au/alamein-streetintersections-upgrade

scan the QR code

@ roadcomms@logan.qld.gov.au

**%** 07 3412 3412

欲了解更多信息 请参访下列网址查询:

logan.qld.gov.au/alamein-street-intersectionsupgrade

ਹੋਰ ਜਾਣਕਾਰੀ ਲਈ ਸਾਡੀ ਵੈੱਬਸਾਈਟ: logan.qld.gov.au/ alamein-street-intersections-upgrade 'ਤੇ ਜਾਓ"

Mo nisi fa'amatalaga, asiasi le matou upega tafa'ilagi: **logan.qld.gov.au/alamein-streetintersections-upgrade** 



